BOX ELDER COUNTY PLANNING COMMISSION AGENDA

March 20, 2025

Agenda review with Planning Commissioners at 6:00 p.m.

- 1. CALL TO ORDER 7:00 p.m. (County Commission Chamber Room, Main Floor)
 - a. Roll Call (Commissioners B. Robinson, M. Wilding, J. Holmgren, J. Pugsley, V. Smith, J. Jacobsen, and L. Jensen, B. East, B. Bowen)
- 2. INVOCATION
- 3. PLEDGE OF ALLEGIANCE
- 4. APPROVAL of the February 20, 2025 Planning Commission Minutes.
- 5. UNFINISHED BUSINESS
 - a. **ORDINANCE TEXT AMENDMENT, Z24-005,** Request for a text amendment to Chapter 3-6, Mobile Home Parks, of the Box Elder County Land Use Management & Development Code. **ACTION**
 - b. **THATCHER HILLS SUBDIVISION, SS24-032,** Request for preliminary approval of a 27-Lot subdivision located in the Thatcher area of Unincorporated Box Elder County. **ACTION**
- 6. PUBLIC HEARINGS
 - a. None
- 7. NEW BUSINESS
 - a. HOWELL SITE PLAN, SP25-002, Request for site plan approval of a telecommunications facility expansion located at approximately 17125 W Frontage Road in the Howell area of Unincorporated Box Elder County. ACTION
- 8. WORKING REPORTS
 - a. Low Density Subdivisions
 - b. Agricultural Heritage Area Zone
- 9. PUBLIC COMMENT
- 10. ADJOURN_____

BOX ELDER COUNTY PLANNING COMMISSION MINUTES FEBRUARY 20, 2025

The Board of Planning Commissioners of Box Elder County, Utah met in the Box Elder County Commission Chambers at 7:00 p.m. The following members were present by a roll call, constituting a quorum:

Roll Call	the following Staff was present:
-----------	----------------------------------

Tott Cart		the fatta with stegg weis present.	
Mellonee Wilding	Excused		
Jed Pugsley	Vice Chair	Scott Lyons	Comm Dev Director
Lonnie Jensen	Member	Marcus Wager	County Planner
Bonnie Robinson	Member	Destin Christiansen	County Planner
Jared Holmgren	Member	Stephen Hadfield	Excused
Jennifer Jacobsen	Member	Boyd Bingham	Co. Commissioner
Brandon East	Member	Diane Fuhriman	Executive Secretary
Vance Smith	Alternate/Member		
Brian Bowen	Alternate/Member		

Vice Chairman Jed Pugsley called the meeting to order at 7:00 p.m.

The Invocation was offered by Commissioner Bonnie Robinson. Pledge was led by Commissioner Lonnie Jensen.

The following citizens were present & signed the attendance sheet

See Attachment No. 1 – Attendance Sheet.

The Minutes of the December 19, 2025 meeting were made available to the Planning Commissioners prior to this meeting and upon review a **Motion** was made by Commissioner Jared Holmgren to approve the minutes as written. The motion was seconded by Commissioner Lonnie Jensen and passed unanimously.

UNFINISHED BUSINESS - NONE

PUBLIC HEARINGS

ZONING MAP AMENDMENT, Z25-002, Request for a zone change of 1.5 acres from R-1-20 (Residential District-20,000 sq. ft.) to M-G (General Industrial) located at approximately 11145 North 11600 West in the Bothwell area of unincorporated Box Elder County. ACTION

Staff explained the applicant is requesting 1.5 acres be re-zoned to allow for a cabinet and machine shop. The land uses surrounding the property are Agricultural and Residential. The surrounding zones are R-1-20 and RR-5. Zoning map amendments are a legislative proceeding and decisions shall be based on "reasonably debatable" standards as follows:

The decision-making authority shall determine what action, in its judgment, will reasonably promote the public interest, conserve the values of other properties, avoid incompatible development, encourage appropriate use and development, and promote the general welfare.

In making such determination, the decision-making authority may consider the following:

(1) Testimony presented at a public hearing or meeting; and (2) personal knowledge of various conditions and activities bearing on the issue at hand, including, but not limited to, the location of businesses, schools, roads and traffic conditions; growth in population and housing; the capacity of utilities; the zoning of surrounding property; and the effect that a particular proposal may have on such conditions and activities, the values of other properties, and upon the general orderly development of the County.

The decision-making body should state on the record the basis for its decision.

Staff read the standards for reviewing zoning map amendments as they apply to this request:

- A. Whether the proposed amendment is consistent with goals, objectives and policies of the County's General Plan; The General Plan: States that future land use decisions should enhance our towns and cities, focusing most of the growth there and that decisions should support our farmers and ranchers in their agricultural stewardship. For the Thatcher/Penrose area, the General Plan states that "large lot zoning should continue, including R-1-20, RR-1, and larger A-20 zones, which encourage continued agriculture." The Box Elder County vision suggests continuing the agricultural heritage of the area and allowing for some flexible lot sizes through rural residential clustering.
- **B.** Whether the proposed amendment is harmonious with the overall character of existing development in the vicinity of the subject property; The subject property is 1 of 5 lots of the Keith H. Anderson Minor Subdivision. The area is mainly a combination of agricultural uses and some residential homes. The Planning Commission needs to decide if an M-G zone could be considered harmonious. Aside from the applicant's desired uses, other M-G uses could comprise anything from gas stations, auto repair shops, etc. to petroleum products manufacturing (petroleum refining, paving materials, roofing materials, etc.) and iron/steel foundries and manufacturing.
- C. The extent to which the proposed amendment may adversely affect adjacent property; and The proposed zoning could affect adjacent properties; however, the public hearing process may bring forth additional information.
- D. The adequacy of facilities and services intended to serve the subject property, including, but not limited to, roadways, parks and recreation facilities, police and fire protection, schools, storm water drainage systems, water supplies, and waste water and refuse collection. It is likely that the facilities and services already exist; however, the developer would have to verify this and bring them into the project.

The public hearing was then opened for comments.

Lanny Lewis, applicant, explained he used the building to make altars for temples before retiring and losing his eyesight 2 ½ years ago. He has no use for the facility anymore but has found someone who he thinks would be a perfect fit for the building.

Aaron Hill is the interested party purchasing the property. The use of this property will be for a small machine shop. He said the facility is already equipped with everything he needs to run his business. He understands he needs a conditional use permit to do what he wants with the building.

Hearing no further comments, a motion was made by Commissioner Jared Holmgren to close the public hearing on Zoning Map Amendment Z25-002. The motion was seconded by Commissioner Bonnie Robinson and passed unanimously.

ACTION

Commissioner Bonnie Robinson has concerns with the request not following the General Plan of keeping industry close to the cities and protecting agriculture. It seems like a harsh zone switch with all that is allowed in the M-G zone. This also sets a precedent. If one is allowed, the commission will have to allow all.

Commissioner Jed Pugsley confirmed the conditional uses stay with the property. If a new property owner wanted to do something else allowed in the zone, the new property owner would need a new Conditional Use Permit. Commissioner Pugsley verified the shop has been used as a cabinet shop for five years.

Commissioner Jennifer Jacobsen agrees with Commissioner Robinson about a precedent being set. If she lived in the area she wouldn't care if a machine shop was there, but she would care if six more popped up, or if they were something other than cabinet shops and fall underneath one of the other uses not quite as attractive as a cabinet shop.

Commissioner Vance Smith said there are a handful of home businesses in the area. He likes little industry-like cabinet shops and home shops and people working out of them. Commissioner Smith said he champions the idea. The property is only an acre and a half so it can't be used for a large factory or anything similar. The zoning does mess with it being harmonious to the area, but things do change and they have got to start somewhere. He is personally in favor of the zone change.

MOTION: A Motion was made by Commissioner Jared Holmgren to forward a recommendation of approval to the County Commission for application Z25-002, a request for a zone change from R-1-20 (Residential District-20,000 sq. ft.) to M-G (General Industrial) located at approximately 11145 N. 11600 W in the Bothwell area of unincorporated Box Elder County and adopting the conditions and findings of staff. The motion was seconded by Commissioner Vance Smith and carried with Commissioners Bonnie Robinson voting nay.

CONDITIONS:

- 1. Compliance with Article 5 of the Box Elder County Land Use Management & Development Code.
- 2. Compliance with Article 2-2-080, Zoning Map and Text Amendments, of the Box Elder County Land Use Management & Development Code.
- 3. Compliance with all applicable County, State, and Federal laws regulating the proposed use, including all current licenses, permits, etc.

ORDINANCE TEXT AMENDMENT, Z25-003, Request to amend various sections of the Box Elder County Land Use Management & Development Code. ACTION

Staff explained a couple of months ago modifications were made to different portions of code allowing administrative conditional use permits for a number of different uses. Not realizing there was written language in those individual chapters needing to be modified also, this request modifies the language in those chapters of conditional use versus administrative.

Staff read the standards for reviewing zoning text amendments as they apply to this request:

- A. Whether the proposed amendment is consistent with goals, objectives and policies of the County's General Plan; The County's General Plan states that future land use decisions will consider the following: promoting development patterns consistent with, and sensitive to, resident preferences; and balancing private property rights with public interests.
- **B.** Whether the proposed amendment is harmonious with the overall character of existing development in the vicinity of the subject property; This text amendment updates different portions of the Code that are conflicting with other updated sections of the Code. The Planning Commission needs to decide if this amendment would be harmonious.
- C. The extent to which the proposed amendment may adversely affect adjacent property; and The proposed text amendment should not have an adverse effect on adjacent property.
- D. The adequacy of facilities and services intended to serve the subject property, including, but not limited to, roadways, parks and recreation facilities, police and fire protection, schools, storm water drainage systems, water supplies, and waste water and refuse collection. The proposed text amendment is county-wide and should not have an effect on the adequacy of facilities.

Staff said the accessory dwelling units were updated to an administrative conditional use permit and all tables were updated where ADUs existed. The actual wording in the accessory dwelling unit chapter did not get changed. The same thing happened with kennels, the chapter still had the written language of a conditional use. In Chapter 5-1-150 the building height was limited to 25 feet in the unzoned areas, zoned areas allow 35 feet. The building height has been corrected to 35 feet for both zones.

The public hearing was then opened for comments.

Hearing no comments, a motion was made by Commissioner Bonnie Robinson to close the public hearing on the Ordinance Text Amendment, Z25-003. The motion was seconded by Commissioner Lonnie Jensen and passed unanimously.

ACTION

Staff pointed out accessory buildings to one, two, three, and four family dwellings are no longer allowed but they do exist. Staff suggested the Planning Commission make their motion to the County Commission with the condition the language in Chapter 5-1-150 be reviewed and approved by the County Attorney.

MOTION: A Motion was made by Commissioner Bonnie Robinson to forward a recommendation of approval to the County Commission for application Z25-003, a request to amend various sections of the Box Elder County LUM&DC adopting the conditions and findings of staff and that the language in Chapter 5-1-150 be reviewed and approved by the County Attorney. The motion was seconded by Commissioner Jared Holmgren and passed unanimously.

CONDITIONS:

- 1. Compliance with Article 5 of the Box Elder County Land Use Management & Development Code.
- 2. Compliance with Article 2-2-080, Zoning Map and Text Amendments, of the Box Elder County Land Use Management & Development Code.
- 3. Compliance with all applicable County, State, and Federal laws regulating the proposed use, including all current licenses, permits, etc.

(See Attachment No. 2 – Amendments.)

NEW BUSINESS

HOMESTEAD AT EAST GARLAND, SS25-001, Request for preliminary approval of a 27-Lot subdivision located at approximately 13500 North 4400 West in the East Garland area of Unincorporated Box Elder County. ACTION

Staff said the applicant is requesting preliminary approval for 27 new lots (in 2 phases) approximately 0.5 to 1.96 acres in size with a remainder portion on the west. The existing parcel is approximately 52.34 acres in size. The land uses surrounding the property are Agricultural and Residential; the surrounding zoning is Unzoned. Culinary water will be provided by Ukon Water Company for the 13 lots in Phase One. Staff said most county departments are currently reviewing the plat and plans provided. Staff is waiting for an updated plat. Modifications to the proposed preliminary plat will need to be made to bring it into conformance with the BEC LUM&DC.

Commissioner Jared Holmgren would like to see an updated plat showing where the storm drain water is going to go and the easements listed for the canals and ditches.

Commissioner Bonnie Robinson said ditches come with drainage issues. She would like to see some discussion concerning drainage for storm water and irrigation.

Staff stated drainage was part of the road department discussion. The developer wanted to use swales but the road department determined swales often get filled in and do not function well as drainage.

Commissioner Jed Pugsley understands this is a preliminary plat, but there are a lot of issues needing to be addressed and corrected.

Garth Day, applicant, said the main canal will be re-routed. The other ditches are in the 2nd phase. All of the storm water will be running back toward the Malad River. He will discuss with the road department if the county prefers to have the storm water in pipes or if a swale system would work. Mr. Day explained Ukon Water Company is providing the culinary water but, as the developer, they will provide a secondary water system.

MOTION: A Motion was made by Commissioner Jared Holmgren to table preliminary approval of application SS25-001, a 27-lot subdivision located in East Garland until the storm water and irrigation canals have been added to the plat. The motion was seconded by Commissioner Vance Smith and unanimously carried.

ALMA WALKER CAMPGROUND, CUP25-001, Request for a Conditional Use Permit for a small campground located at approximately 3792 West 3600 North in the Corinne area of Unincorporated Box Elder County. ACTION

Staff said the applicant seeks to build a campground consisting of six tent sites, two day use areas, and two group sites. An annexation petition was filed with Corinne City which was denied. A flood plan permit has been approved. The land use surrounding the property is Agricultural; the surrounding zoning is A-20 and RR-20.

Staff read the standards for mitigation of reasonably anticipated detrimental effects arising from the conditional use:

- Decreased street service levels and/or traffic patterns including the need for street
 modifications such as dedicated turn lanes, traffic control devices, safety, street
 widening, curb, gutter and sidewalks, location of ingress/egress, lot surfacing and
 design of off-street parking and circulation, loading docks, as well as compliance with
 off-street parking standards.
- 2. Negative impacts on the adequacy of utility systems, service delivery, and capacities, including the need for such items as relocating, upgrading, providing additional capacity, or preserving existing systems.
- 3. Negative impacts on connectivity and safety for pedestrians and bicyclists.
- 4. Detrimental effects by the use due to its nature, including noise that exceeds sound levels normally found in residential areas, odors beyond what is normally considered acceptable within the district including such effects as environmental impacts, dust, fumes, smoke, odor, noise, vibrations; chemicals, toxins, pathogens, gasses, heat, light, electromagnetic disturbances, glare, and radiation. Detrimental effects by the use may include hours of operation and the potential to create an attractive nuisance.
- 5. Environmental impacts that increase the risk of contamination of or damage to adjacent properties and injury or sickness to people such as waste disposal, fire

- safety, geologic hazards such as fault lines, soil or slope conditions, liquefaction potential, site grading/topography, storm drainage/flood control, high ground water, environmental health hazards, or wetlands.
- 6. Modifications to signs and exterior lighting to assure proper integration of the use.
- 7. Incompatible designs in terms of use, scale, intensity, height, mass, setbacks, construction, solar access, landscaping, fencing, screening, and architectural design and exterior detailing/finishes and colors within the neighborhood in which the conditional use will be located.
- 8. Reduction in the tax base and property values.
- 9. Reduction in the current level of economy in governmental expenditures.
- 10. Insufficient emergency fire service and emergency vehicle access as determined by the County Fire Marshall.
- 11. Reduction in usable open space.
- 12. Inadequate maintenance of the property and structures in perpetuity including performance measures, compliance reviews, and monitoring.

Staff stated all county departments except engineering have reviewed and approved the request.

Commissioner Bonnie Robinson asked about West Corinne Water Company providing water to the campground. She is also concerned with the time frame of how long campers will be allowed to stay at the campground.

Alma Walker, applicant, explained they are just going to do without water for now. The property currently has a Class B water tap which will later be switched to a Class C commercial tap. Mr. Walker said he plans to provide tent camping for day use. He doubts people would want to camp there for weeks and weeks in a tent. Mr. Walker stated there is a lot of private property along the river with no public access. He owns a lot of land along the river and would like to provide access to the public.

MOTION: A Motion was made by Commissioner Jared Holmgren to approve application CUP25-001, a request for a Conditional Use Permit for a small campground located at approximately 3792 West 3600 North in the Corinne area of Unincorporated Box Elder County. The motion was seconded by Commissioner Jennifer Jacobsen and unanimously carried.

CONDITIONS:

- 1. The Engineering Department approves the site plan.
- 2. Compliance with Article 5 of the Box Elder Land Use Management & Development Code.
- 3. Compliance with Article 2-2-100, Conditional Use Permit, of the Box Elder County Land Use Management & Development Code.
- 4. Compliance with Article 2-2-120, Site Plan Review, of the Box Elder County Land Use Management & Development Code.
- 5. Compliance with all applicable county, state, and federal laws regulating the proposed use, including all licenses, permits, etc.

WORKING REPORTS

Parking Standards for Reception Centers

Staff researched parking standards and found there is no rhyme or reason to parking standards in any county in the state. The standard most fitting county code would be private clubs.

Office Space/Retail Commercial: Reception Center: At least 30 spaces. 3.5 spaces per 1,000 sq. ft. Maximum 1 space per 6 seats of total seating Personal Service Shop: capacity, plus 1 space per 100 sq. ft. of assembly area within the main auditorium 5 spaces per 1,000 sq. ft. where there are no fixed seats. Private Club: 1 space for each 3 persons, based on the maximum anticipated capacity of all facilities 1 space per 100 sq. ft. capable of simultaneous use as determined by the land use authority. Recreational/Amusement: **Business or Professional Offices:** 1 space per 5 people up to the max number of people accommodated by the facility - 2 1 space per 200 sq. ft. - 2 places 1 space per 300 sq. ft. of gross floor area -Commercial: 3 places 1 space per 300 gross sq. ft. Dance Hall: Service Commercial Business: 1 space per 100 sq. ft. 1 space per 500 sq. ft. of building area 3 spaces per 100 sq. ft. Assembly Hall: 1 space per 200 sq. ft. of floor space in the 1 space for every 5 seats 1 space for every 3 persons based upon Community Center: maximum occupancy 4 spaces per 1.000 sq. ft. 1 space per 200 sq. ft.

Staff asked the commission if they prefer going by square footage or maximum occupancy. Any type of reception or event center is considered a commercial use and would require a site plan review. An architect would draw up the plans for the center and would also state the occupancy.

The commission discussed the different options for occupancy. Staff will bring this item back as a text amendment on a future agenda.

PUBLIC COMMENTS

Bill Meyers questioned if the irrigation ditches, as explained by the developer of the Homestead Subdivision, are feasible as there is a 100 year easement for water rights in the ditch. His son-in-law who lives next to the proposed subdivision has horses and would like the subdivision to put up a fence to protect his horses and possessions. Mr. Meyers is concerned with how the water, irrigation and run-off are going to be controlled.

Wes Pierson said he hopes the developer would contact the surrounding farmers and get their approval about controlling the water, but there has been zero contact. He has spoken with the county road supervisor about access to the subdivision and found no engineering has been done. He thinks Canal Bank Road cannot handle the amount of traffic that would come with a 27-lot

subdivision. Mr. Pierson thinks there are a lot of things needing to be addressed regarding the Homestead Subdivision.

Brent Shaffer asked who would maintain the ditch after the subdivision has been completed. Who sizes the ditch and handles the flow so the farmers aren't cut short with water? The county and the developer need to take into consideration the new rule from Ukon Water Company about the developer providing secondary water. Does the county want to maintain these systems? He asked if the Bear River Canal Company had been approached to approve these systems.

Hunter Gunderson agrees with Wes Pierson. His main concerns are the ditches and increased traffic. It has been said in these meetings how we want to preserve agriculture and to follow the general plan. He said it feels like a slap in the face when citizens show up to these meetings and those things aren't followed. He would like to see the East Garland Community Plan completed before this subdivision is approved.

ADJOURN

MOTION: A Motion was made by Commissioner Jared Holmgren to adjourn commission

meeting. The motion was seconded by Commissioner Lonnie Jensen and the meeting

adjourned at 8:25 p.m.

Jed Pugsley, Vice-Chair Box Elder County Planning Commission



COMMUNITY DEVELOPMENT DEPARTMENT 01 South Main Street Brigham City, Utah 84302 (435) 734-2634 Fay: (435) 734-2728

(435) 734-2634 Fax: (435) 734-2728 <u>www.boxeldercounty.org</u>

PLANNING COMMISSION STAFF REPORT

Meeting Date: March 20, 2025

Agenda Item #: 5a

Application Type:

Ordinance Text Amendment

APPLICANT(S):

Mitchell James

PROJECT #:

Z24-005

ORDINANCE:

Chapter 3-6, Mobile Home & RV Parks

TYPE OF APPLICATION:

Legislative

REPORT BY:

Scott Lyons, Comm. Dev. Director

BACKGROUND

The applicant has requested a text amendment to Chapter 3-6, Mobile Homes, Mobile Home Subdivisions, & Recreational Vehicle Parks. The original proposal was brought before the Planning Commission as a "working report" in order to get some feedback regarding the changes. What is proposed is mostly a rewrite of the full chapter. The Planning Commission has concerns regarding the potential density of mobile home and RV parks. This and other infrastructure concerns were expressed by the Planning Commission during working reports as well as via email following the meeting. The Planning Commission were open to limited numbers of RVs and expressed openness to the idea of "agritourism" type uses as they are gaining popularity and fit better within a rural county and its limited infrastructure.

UPDATE: Based on feedback from the Planning Commission staff has made substantial revisions to the existing Chapter 3-6. This revision eliminates mobile home subdivisions and RV parks as traditionally regulated and focuses on RV options for short-term agritourism experiences. This amendment includes the definition of "agritourism" (pulled from Utah state code). It also includes crucial items discussed such as length of stay,

number/density of allowed spaces, infrastructure/utility requirements, etc. The proposed language is at the end of this report.

ANALYSIS

County Code:

The Box Elder Land Use Management & Development Code 2-2-080.C allows property owners to initiate amendments to text of the Box Elder County Land Use Management & Development Code. These amendments are decided upon by the County Commission with a recommendation from the Planning Commission.

Land Use Ordinance Standards Review:

Box Elder County Land Use Management & Development Code section 2-2-080 outlines the following standards for review for zoning text amendments.

A. Whether the proposed amendment is consistent with goals, objectives and policies of the County's General Plan;

Tours, hospitality, and educational programs tied in with agritourism are encouraged to be considered.

AGENDA Page 1 of 3



COMMUNITY DEVELOPMENT DEPARTMENT
01 South Main Street
Brigham City, Utah 84302
(435) 734-2634 Fax: (435) 734-2728
www.boxeldercounty.org

The reduction of mobile home and RV park density as currently allowed also aligns with the general plan. Densities that are better served by city infrastructure are better served within cities.

- B. Whether the proposed amendment is harmonious with the overall character of existing development in the vicinity of the subject property;
 - This text amendment would apply to all areas of unincorporated Box Elder County. Staff believes that for unincorporated county this amendment is more harmonious than what is currently in place.
- C. The extent to which the proposed amendment may adversely affect adjacent property; and The proposed amendment should reduce potential negative effects on adjacent properties.
- D. The adequacy of facilities and services intended to serve the subject property, including, but not limited to, roadways, parks and recreation facilities, police and fire protection, schools, storm water drainage systems, water supplies, and waste water and refuse collection.

 As this proposed text amendment would apply countywide, it is difficult to speak to the adequacy of

As this proposed text amendment would apply countywide, it is difficult to speak to the adequacy of facilities and services serving a specific property or area even. With that said, the proposed language only allows RV spaces at a density of one per two acres with a maximum of five spaces total. The proposed language prohibits the host from providing septic waste disposal. The Planning Commission has discussed whether utilities (septic, water, power, etc.) should be left up to the host, or even prohibited and the RV would be self-sustaining for the time spent on the host's property.

FINDINGS:

Based on the analysis of the ordinance text amendment application, staff concludes the following:

- 1. The Box Elder Land Use Management and Development Code does allow for ordinance text amendments subject to review procedures and approval by the County Commission with a recommendation from the Planning Commission.
- 2. The Planning Commission will need to determine if this application meets the standards in Section 2-2-080.

RECOMMENDATION

Based on the information presented in this report, application materials submitted and a review of areas, the Planning Commission should forward a recommendation to the County Commission. As this is a legislative decision, additional information may be taken into account such as public input, resident preferences, private property rights, economic considerations, etc.

If a recommendation of approval is forwarded to the County Commission staff recommends it be subject to the following conditions:

- 1. Compliance with Article 5 of the Box Elder County Land Use Management & Development Code.
- 2. Compliance with Article 2-2-080, Zoning Map and Text Amendments, of the Box Elder County Land Use Management & Development Code.
- 3. Compliance with all applicable County, State, and Federal laws regulating the proposed use, including all current licenses, permits, etc.

AGENDA Page 2 of 3



COMMUNITY DEVELOPMENT DEPARTMENT
01 South Main Street
Brigham City, Utah 84302
(435) 734-2634 Fax: (435) 734-2728
www.boxeldercounty.org

MODEL MOTIONS

<u>Approval</u> – "I move the Planning Commission forward a recommendation of approval to the County Commission, application number Z24-005, an ordinance text amendment adopting the conditions and findings of the staff report, and as modified by the conditions below:

1. List any additional conditions....

<u>Table</u> – "I move the Planning Commission table the review of application number Z24-005, an ordinance text amendment to (give date), based on the following findings:"

1. List reasons for tabling the item, and what is to be accomplished prior to the next meeting date...

<u>Denial</u> – "I move the Planning Commission forward a recommendation of denial to the County Commission, application number Z24-005, an ordinance text amendment based on the following findings:"

1. List findings for denial...

Please feel free to contact Scott Lyons at 435-734-3316 if you have any questions.

AGENDA Page 3 of 3

Chapter 3-6 – Recreational Vehicle Facilities for Agritourism

Sections.

3-6-010.	Purpose and Intent.
3-6-020.	Conditional Use Permit and Site Plan Required.
3-6-030.	Location.
3-6-040.	Standards and Requirements for Recreational Vehicle Facilities for
	Agritourism.

3-6-010. Purpose and Intent.

The purpose and intent of this section is:

- A. To allow for agritourism opportunities that may involve overnight camping in a personal recreational vehicle.
- B. To require agritourism developments that include overnight camping in a personal recreational vehicle will be of such character as to promote the objectives and purposes of this Code; to protect the integrity, characteristics, and value of the area in which agritourism developments are located.

3-6-020. Conditional Use Permit and Site Plan Required.

The development of a recreational vehicle facility for agritourism purposes requires an Administrative Conditional Use Permit approved by the Zoning Administrator. As such, each facility must comply with Section 2-2-110, Administrative Conditional Use Permit of this Land Use Management & Development Code.

Additionally, each recreational vehicle facility for agritourism must comply with Section 2-2-120, Site Plan Review of this Land Use Management & Development Code.

3-6-030. Location.

A. Recreational vehicle facilities for agritourism shall be allowed in all unzoned areas and zones of a density of five (5) acres or greater. A minimum of five (5) acres is required for a recreational vehicle facility for agritourism. A single owner

- across contiguous parcels may count all their acreage used for agricultural production towards the minimum acreage requirement.
- B. Recreational vehicles shall not be used at any place within the established boundaries of the County, at any time, for living quarters except in designated camping areas or recreational vehicle parks.
- C. Recreational vehicles which are not in use may be temporarily stored on a private residential lot or parcel of land, provided they do not violate any section of this Code and are not parked in the public right-of-way or front yard. Long term storage of recreational coaches, maintenance operations, reconstruction, or construction activities are permitted within enclosures only and in zoning districts allowing such uses.

3-6-040. Standards and Requirements for Recreational Vehicle Facilities for Agritourism.

- A. The Zoning Administrator and all other applicable county departments shall review the proposed development plan to determine its compliance with all portions of the County General Plan and, among other things, shall attempt to make sure that such development will constitute an environment of sustained desirability and stability and that it will not adversely affect amenities in the surrounding area. Standards higher than the minimum standards contained in this Code may be required if necessary for local conditions of health, safety, and protection of property, and to ensure that the development will mix harmoniously with contiguous and nearby existing and planned uses.
- B. The Zoning Administrator shall not approve any application for an administrative conditional use permit for a recreational vehicle facility for agritourism if the developer cannot fully address items B.1-5. and C.1-11. to the approval of applicable county departments, or if the Zoning Administrator determines there would be unusual danger of flood, fire or other hazard, or if the proposed development would be of such character or in such a location that it would:
 - 1. Create excessive costs for public services and facilities.
 - 2. Endanger the health or safety of the public.
 - 3. Unreasonably hurt or destroy the environment.
 - 4. Cause excessive air or water pollution, or soil erosion, or

- 5. Be inconsistent with any adopted general or specific plan of the area in which it is to be placed.
- C. The development shall conform to the following standards and requirements:
 - 1. The area shall be in one ownership.
 - 2. Recreational vehicle facilities are limited to a density of one space per two acres of land. Facilities are limited to five sites maximum.
 - 3. Recreational vehicle spaces must meet the required minimum setbacks for main buildings of the zone in which the development is located.
 - 4. All parking shall be accommodated on site for all visitors.
 - 5. No individual space in a recreational vehicle facility for agritourism shall be occupied by an individual recreational vehicle for more than seven (7) days consecutively. This Code prohibits the use of individual recreational vehicle spaces in recreational vehicles facilities for agritourism as a location for permanent living.
 - 6. Any recreational vehicle facility for agritourism shall comply with and conform to all other zoning laws, rules, regulations; building codes, fire codes, public works standards, as well as all other codes and requirements applicable to a structure or development within the zone in which said recreational vehicle facility is located.
 - 7. Prerequisite to the operation of any recreational vehicle facility for agritourism in the County shall be the obtaining of an annual business license from the County.
 - 8. In the event a recreational vehicle facility for agritourism is not completed according to the approved Site Plan, or operated and maintained according to the approved Administrative Conditional Use Permit or this Land Use Management & Development Code, the Administrative Conditional Use Permit and annual business license may be denied or revoked.
 - 9. The premises on which any recreational vehicle facility for agritourism is located, used, or occupied shall be maintained in a clean, orderly and sanitary condition. The accumulation of any rubbish, waste, weeds, inoperative vehicles, or other unsightly material thereon shall constitute a public nuisance and a violation of this Code. Reasonable guarantees to assure compliance with this requirement will be required of the developer and/or owner as a condition of administrative conditional use permit approval and ultimately the issuance of the annual County business license.

- 10. Recreational vehicle facilities shall comply with all applicable sections of Article 5: Regulations of General Applicability of the Land Use Management & Development Code.
- 11. In addition to meeting the above requirements and conditions, and conforming to the other laws of the County, all recreational vehicle facilities for agritourism shall also conform to all applicable state regulations. In the event of any conflict between said regulations and this Chapter, the more strict regulation shall take precedence.
- 12. It is recommended that the host provide guests with a list of nearby RV services such as dump stations, potable water, and repair services.

1-3-040. Definitions.

Agritourism: The combination of agricultural production with tourism to attract participants from the general public to an agricultural enterprise for the entertainment, recreation, or education of the participants.



COMMUNITY DEVELOPMENT DEPARTMENT

01 South Main Street Brigham City, Utah 84302 (435) 734-2634 Fax: (435) 734-2728

www.boxeldercounty.org

PLANNING COMMISSION STAFF REPORT

Meeting Date: March 20, 2025

Agenda Item #: 5b

Application Type:

Preliminary Subdivision

APPLICANT(S):

Randy Moulding, Jim Flint

PROJECT #:

SS24-032

ADDRESS:

Appx.: 10800 North 11600 West, Thatcher

ZONE:

RR-1 (Rural Residential-1 acres)

PARCEL #:

05-101-0030

BACKGROUND

The applicants are requesting preliminary approval of the Thatcher Hills Subdivision preliminary plat consisting of three (3) phases located in the Thatcher area of unincorporated Box Elder County. The proposed subdivision is for 27 new lots total, averaging 1.06 acres in size each. The proposed lots combined are 28.66 acres in size.

UPDATE: A geotech report has been submitted and reviewed. Our GIS and Building Dept. have approved the preliminary application. The only review done for preliminary applications has been sent to the applicant and their engineer. Staff is awaiting a response and updated plat.

ANALYSIS

Land Use Ordinance Standards Review:

Land Use Management & Development Code 6-1-130 requires the subdivision of property receive preliminary approval from the Box Elder County Planning Commission.

Surrounding Land Use and Zoning:

Direction	<u>Land Use</u>	<u>Zoning</u>
North	Agriculture	A-20
South	Residential	R-1-8
East	Agriculture	A-20/Unzoned
West	Rural Residential/Agriculture	RR-1, R-1-20

Access:

Access will come off of 11600 West and 10400 North for the subdivision as well as new, additional road stubs dedicated for future development.

Utilities:

The County has received all utility will-serve letters from the power, gas, and water (for Phase 1 only) companies and they are satisfactory for this subdivision. We have also received a feasibility letter from the Bear River Health Department for Phase 1. A geotechnical report has been received and reviewed.

Setbacks:

All setbacks for the RR-1 zone can be met. Setbacks will be reviewed and enforced during the building permit process.

County Department Reviews:

AGENDA Page 1 of 6



COMMUNITY DEVELOPMENT DEPARTMENT 01 South Main Street Brigham City, Utah 84302

(435) 734-2634 Fax: (435) 734-2728 www.boxeldercounty.org

This application is a preliminary subdivision plat application. All applicable County departments are currently reviewing this subdivision – Comments can be provided at the Planning Commission meeting.

Findings:

Based on the analysis of the proposed subdivision plat and a survey of surrounding area, staff concludes the following:

 With conditions outlined in the recommendation section of the staff report, the preliminary subdivision plat will comply with the preliminary subdivision regulations of Box Elder County, after all of the comments are satisfied.

RECOMMENDATION

Based on the information presented in this report, application materials submitted and the site review, **if the Planning Commission APPROVES the preliminary plat**, staff recommends the following conditions:

- 1. Compliance with all County Staff reviews and comments.
- 2. Compliance with Article 5, Regulations of General Applicability, of the Box Elder County Land Use Management & Development Code.
- 3. Compliance with Chapter 6-1, Subdivisions, of the Box Elder County Land Use Management & Development Code.
- 4. Compliance with all applicable County, State, and Federal laws regulating the proposed use, including all current licenses, permits, etc.

MODEL MOTIONS

<u>Approval</u> – "I move the Planning Commission approve application number SS24-032, a preliminary plat for the Thatcher Hills Subdivision, all phases, located in unincorporated Box Elder County, and adopting the exhibits, conditions and findings of the staff report, and as modified by the conditions below:

1. List any additional conditions....

<u>Table</u> – "I move the Planning Commission table application number SS24-032, a preliminary plat for the Thatcher Hills Subdivision, all phases, located in unincorporated Box Elder County, to (give date), based on the following findings:"

1. List reasons for tabling the item, and what is to be accomplished prior to the next meeting date...

<u>Denial</u> – "I move the Planning Commission deny application number SS24-032, a preliminary plat for the Thatcher Hills Subdivision, all phases, located in unincorporated Box Elder County based on the following findings:"

1. List findings for denial...

Please feel free to contact Destin Christiansen at 435-695-2547 with any questions.

AGENDA Page 2 of 6

Brigham City, Utah 84302 (435) 734-2634 Fax: (435) 734-2728 www.boxeldercounty.org

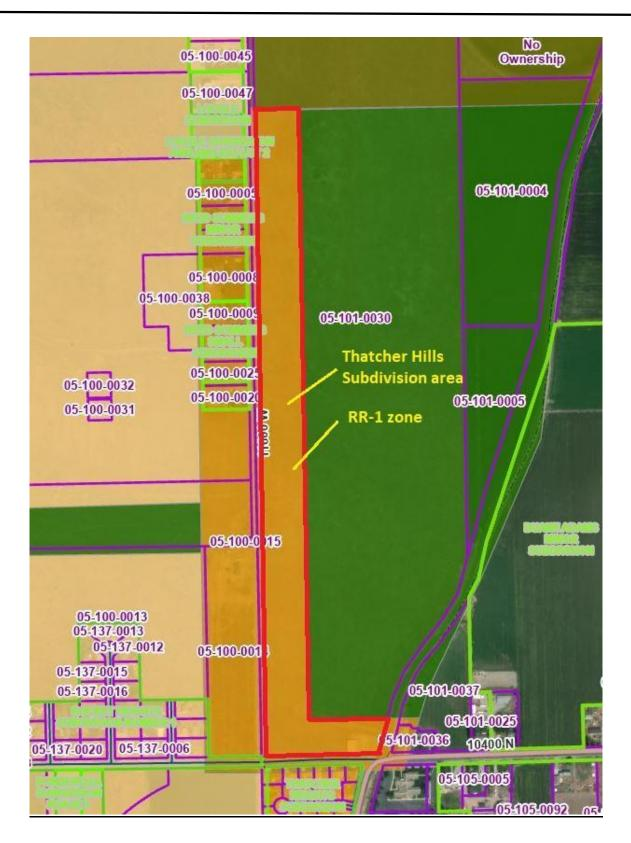




AGENDA Page 4 of 6







AGENDA Page 5 of 6

www.boxeldercounty.org



LOT 1 LOT 2 LO1 A TOL LOT 5 201 6 ZZZZZ S TOL 6 107 LOT TO 113 ACRES N _22,91.69 S _00'261 LOT 12 PHASE 2 # "75'01'88 S "00.74 \$1 107 \$101 2 89.16,57 101 H LOT 15 201 TOL Ž 107 SI TOL **201 TOJ** LOT ACRES PHASE LOT ACRES 22 TO1 57 LOT 23 101 157 408 2 LOT 24 HTRON OOPOL

AGENDA Page 6 of 6



COMMUNITY DEVELOPMENT DEPARTMENT 01 South Main Street Brigham City. Utah 84302

Meeting Date: March 20, 2025

Agenda Item #: 7a

(435) 734-2634 Fax: (435) 734-2728 <u>www.boxeldercounty.org</u>

PLANNING COMMISSION STAFF REPORT

Application Type:

Site Plan -

Telecommunications Facility

APPLICANT(S):

Corey Edwards

PROJECT #:

SP25-002

ZONE:

Un-Zoned

PARCEL#:

07-004-0077

TYPE OF ACTION:

Administrative

REPORT BY:

Marcus Wager,

Sr. County Planner

BACKGROUND

The applicant is requesting approval for a Site Plan for an expanded telecommunications facility on 6.13 acres located in the Howell area.

Surrounding Land Use and Zoning:

Direction	<u>Land Use</u>	Zoning []
North	Agriculture	Un-Zoned
South	Agriculture	Un-Zoned
East	Freeway/Agriculture	Un-Zoned
West	Agriculture	Un-Zoned

ANALYSIS

County Code:

Land Use Ordinance Standards Review:

Box Elder County Land Use Management & Development Code Section 2-2-120.D.2.c allows telecommunication facilities as a commercial use in un-zoned areas as a permitted use subject to Site Plan approval. Section 2-2-090 outlines the following standards for approval for permitted uses.

- A. The proposed use shall be allowed as a permitted use in the applicable zone. Yes.
- B. The proposed use shall conform to development standards of the applicable zone. The review process is currently underway, once finished the development will conform.
- C. The proposed use shall conform to all applicable regulations of general applicability and regulations for specific uses set forth in this Code. The review process is currently underway, once finished the development will conform.
- D. The proposed use shall conform to any other applicable requirements of Box Elder County Ordinances. The review process is currently underway, once finished the development will conform.
- E. If the proposed use is located on a lot or parcel which has been subdivided without County approval a subdivision plat shall be approved and recorded as a condition of approval. N/A.

Setbacks:

All buildings can and will meet setbacks for Un-Zoned areas.

Access:

Access to the property is obtained via a frontage road, an existing County Road.

AGENDA Page 1 of 4



COMMUNITY DEVELOPMENT DEPARTMENT 01 South Main Street Brigham City, Utah 84302 (435) 734-2634 Fax: (435) 734-2728

www.boxeldercounty.org

County Department Review:

The review process is currently underway; only one department is currently still reviewing the application. If an update is available before the meeting I will give an update at the meeting.

FINDINGS:

Based on the analysis of the Site Plan application, staff concludes the following:

- 1. The Box Elder Land Use Management and Development Code does allow for commercial uses in the un-zoned areas which are approved by the Planning Commission through a Site Plan review.
- 2. The Site Plan will conform to all requirements within the Box Elder Land Use Management and Development Code after all comments from staff have been satisfied.

RECOMMENDATION

Based on the information presented in this report, application materials submitted and the site review, <u>staff</u> <u>recommends the Planning Commission APPROVE the site plan</u> subject to the following conditions:

- 1. Compliance with all comments from Staff
- 2. Compliance with Section 2-2-090 of the Box Elder County Land Use Management & Development Code.
- 3. Compliance with Article 5, Regulations of General Applicability, of the Box Elder County Land Use Management & Development Code.
- 4. Compliance with all applicable County, State, and Federal laws regulating the proposed use, including all current licenses, permits, etc.

MODEL MOTIONS

<u>Approval</u> – "I move the Planning Commission approve application number SP25-002, a Site Plan for a telecommunications facility, and adopting the conditions and findings of the staff report, and as modified by the conditions below:

1. List any additional conditions....

<u>Table</u> – "I move the Planning Commission table the review of application number SP25-002, a Site Plan for a telecommunications facility, to (give date), based on the following findings:"

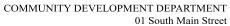
1. List reasons for tabling the item, and what is to be accomplished prior to the next meeting date...

<u>Denial</u> – "I move the Planning Commission deny application number SP25-002, a Site Plan for a telecommunications facility, based on the following findings:"

1. List findings for denial...

Please feel free to contact Marcus Wager at 435-734-3308 if you have any questions.

AGENDA Page 2 of 4





Brigham City, Utah 84302 (435) 734-2634 Fax: (435) 734-2728

www.boxeldercounty.org



AGENDA Page 3 of 4



Brigham City, Utah 84302

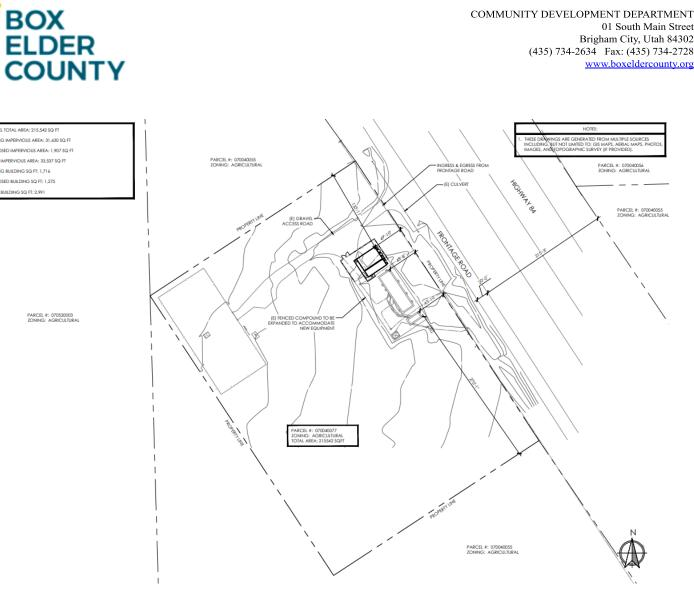
(435) 734-2634 Fax: (435) 734-2728

www.boxeldercounty.org

STING IMPERVIOUS AREA: 31,630 SQ FT ROPOSED IMPERVIOUS AREA: 1,907 SQ FT OTAL IMPERVIOUS AREA: 33,537 SQ FT EXISTING BUILDING SQ FT: 1,716 ROPOSED BUILDING SQ FT: 1,275

TAL BUILDING SQ FT: 2,991

PARCEL #: 070520003 ZONING: AGRICULTURAL



AGENDA Page 4 of 4